

Palou Avenue Streetscape Improvement Project

Barneveld Avenue to Crisp Road

Jennings Plaza and Additional Safety Improvements Community Meeting #4 February 10, 2016



Agenda

Welcome and introductions

5 minutes

10 minutes

- Project overview, history and goals
 - Additional safety improvements and 45 minutes Jennings Plaza update
 - **Questions and answers**

15 minutes



Project Team

SAN FRANCISCO PUBLIC WORKS

Oscar Gee, Project Manager

Marci Camacho, Project Management Assistant

Bo Sousa, Streets and Highways

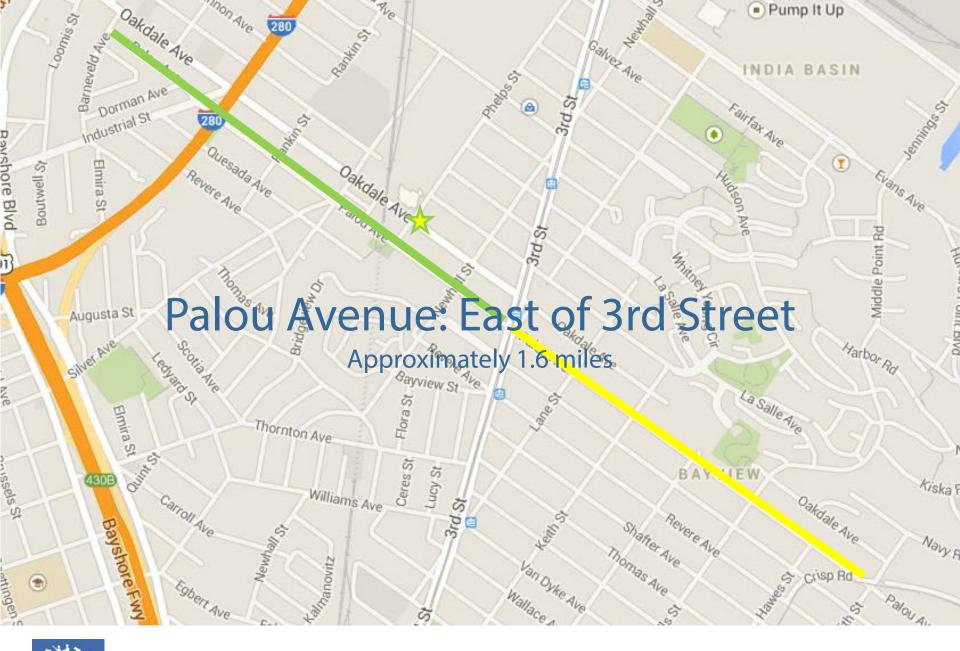
Bill Bulkley, Landscape Architect

Julian Pham, Public Affairs

MUNICIPAL TRANSPORTATION AGENCY

Felipe Robles, Transportation Planner







Schedule

Current – June 2015 July 2015 – May 2016 May 2016 – Sept 2016 October 2016 – 2017

planning phase design phase bid/ award construction



Overall Project Budget: Approximately \$10 million contributed by the following programs:

Streetscape program (2011 Prop B funds) Paving program Sewer program New: Jennings Plaza Grant: \$450,000 New: SFMTA-Oakdale / Phelps bulbs New: Vision Zero SF program





Improve pedestrian safety

Provide traffic calming

VISION

SAFETY

IN ACTION

Greening







Project Goals

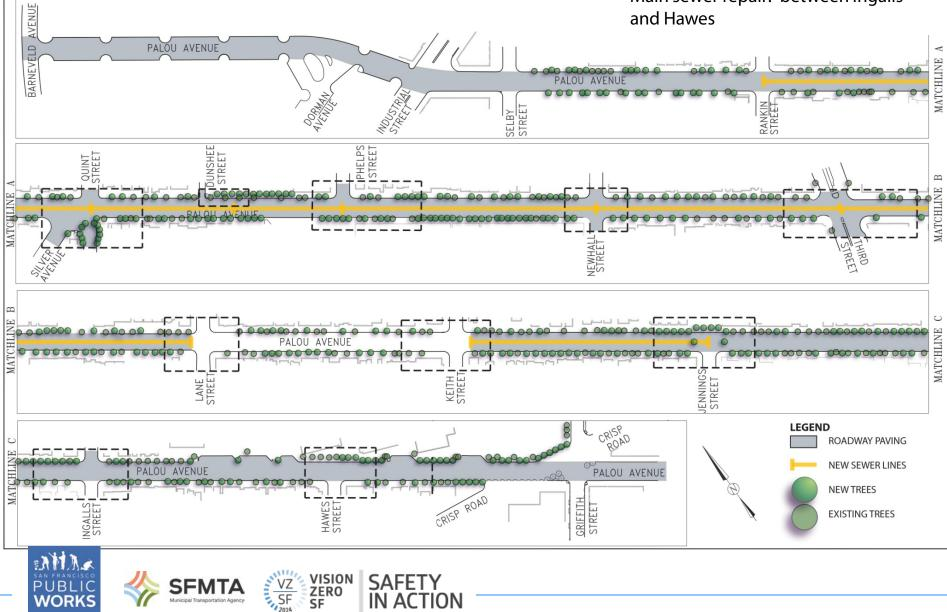
Review pedestrian safety, traffic calming, greening, and improved traffic times project goals with guiding policies from:

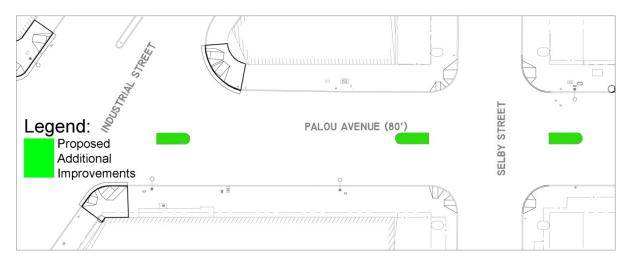
- Better Streets Plan
- Complete Streets Policy
- Bicycle Plan
- Vision Zero SF
- Muni Forward
- Green Connections
- Candlestick & Hunters Point Shipyard long-term plan

Key plan for intersection concepts

Sewer work not shown on Key Plan:

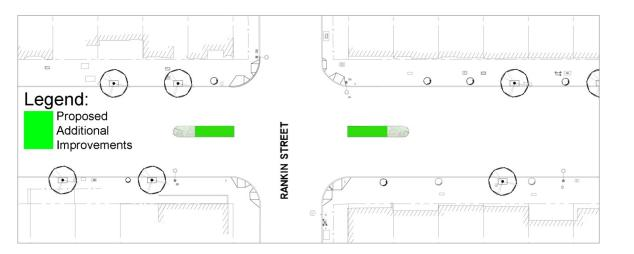
- Side sewer lateral replacement between Jennings and Ingalls
- Main sewer repair: between Ingalls and Hawes





Industrial and Selby streets

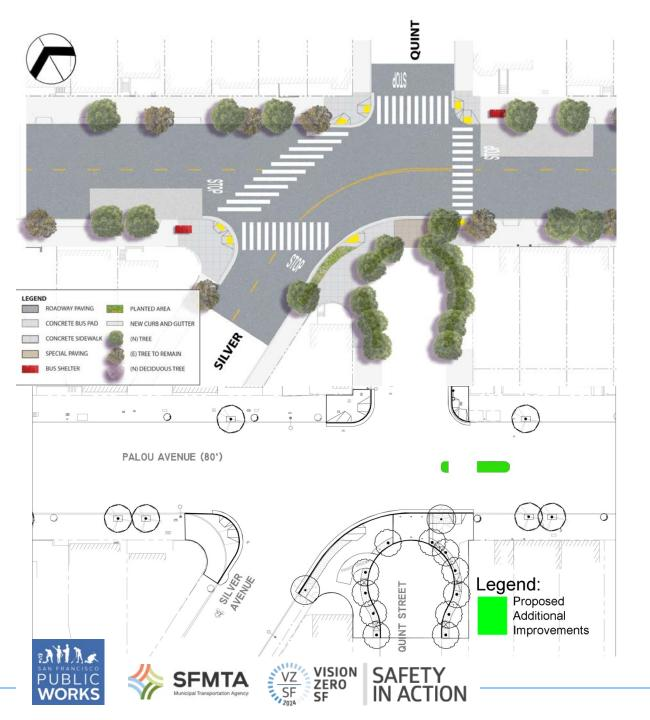
Proposed: add median islands



Rankin Street

Proposed: add planted median islands





Quint to Silver

Recent plan

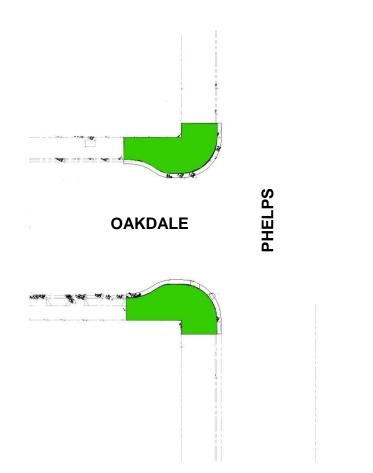
Proposed: add median island



Recent plan

Proposed: Add bulb-out and planted median island

Oakdale and Phelps Streets





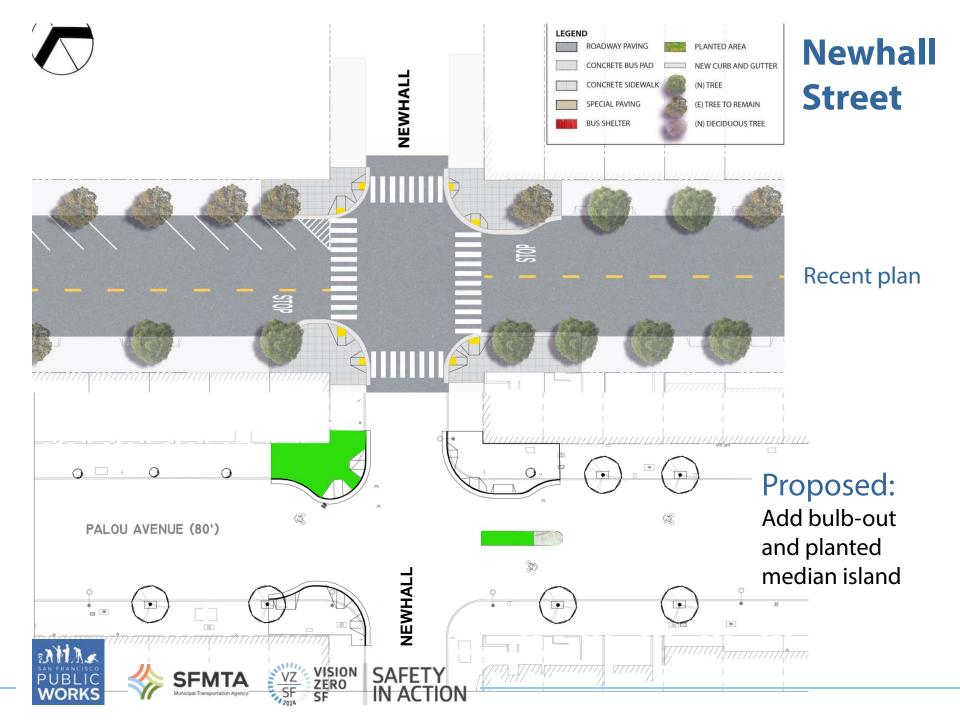


Dunshee Street

No change

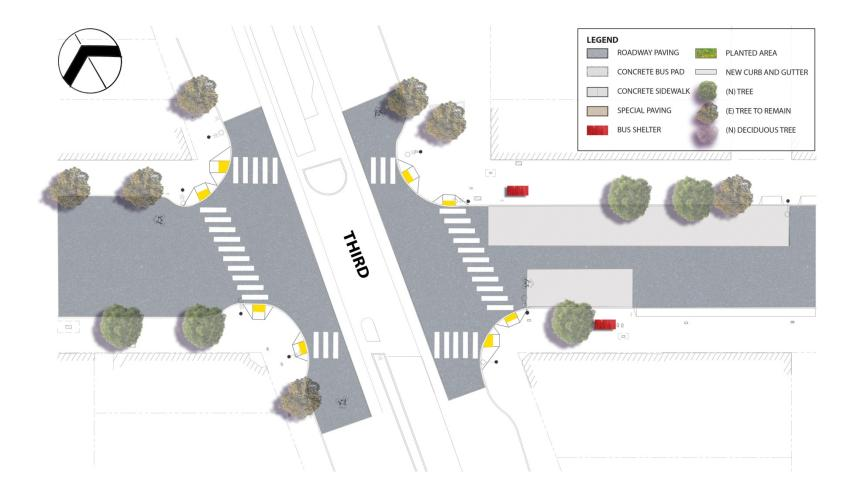




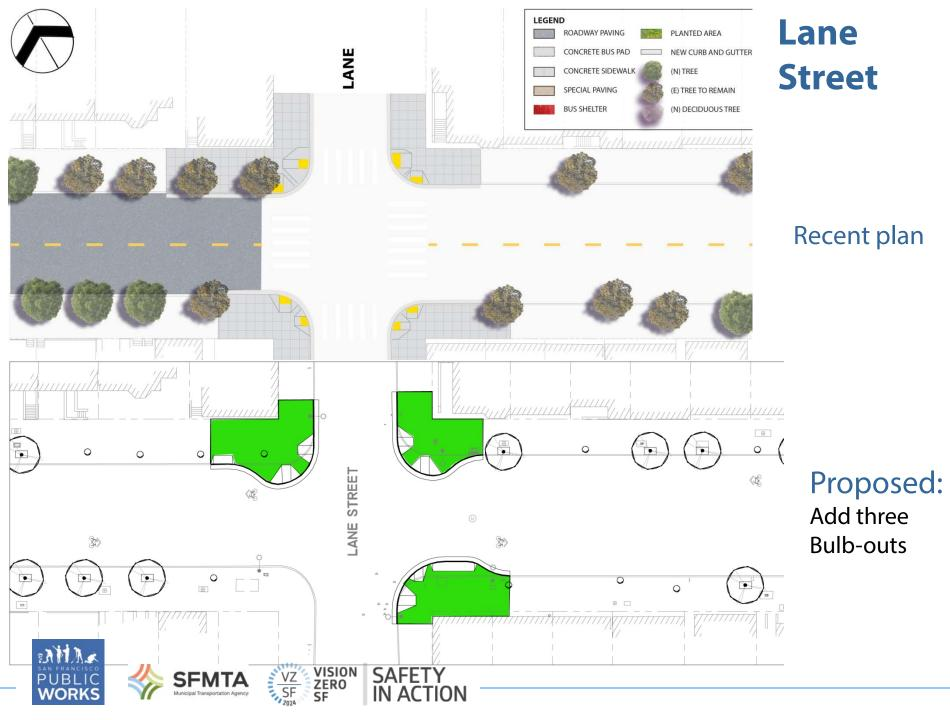


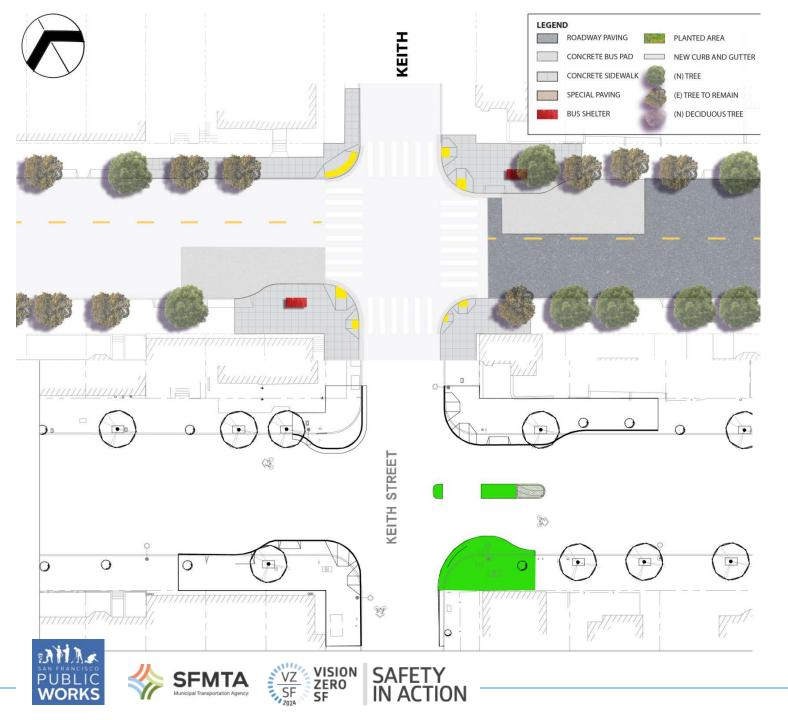
3rd Street

No change







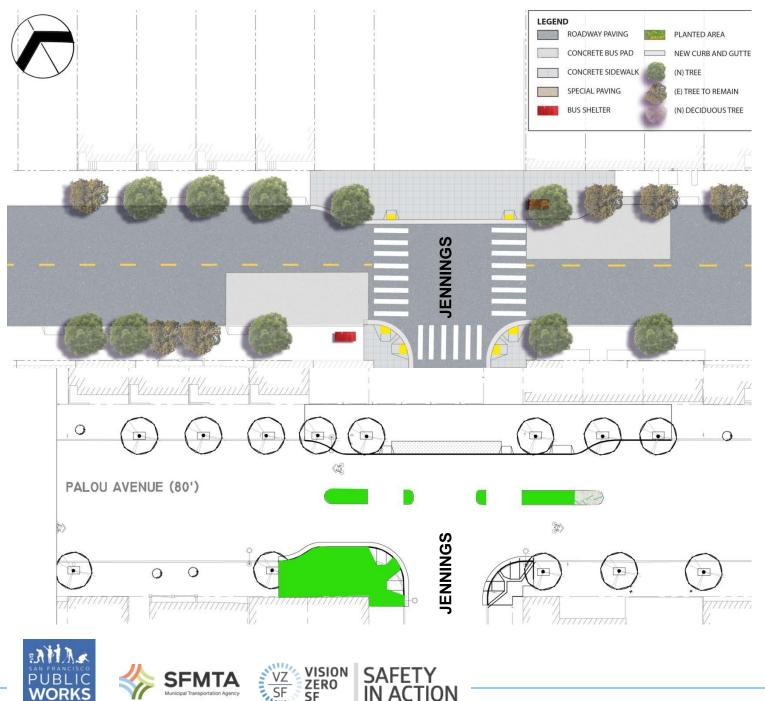


Recent plan

Keith

Street

Proposed: Add bulb-out and planted median island

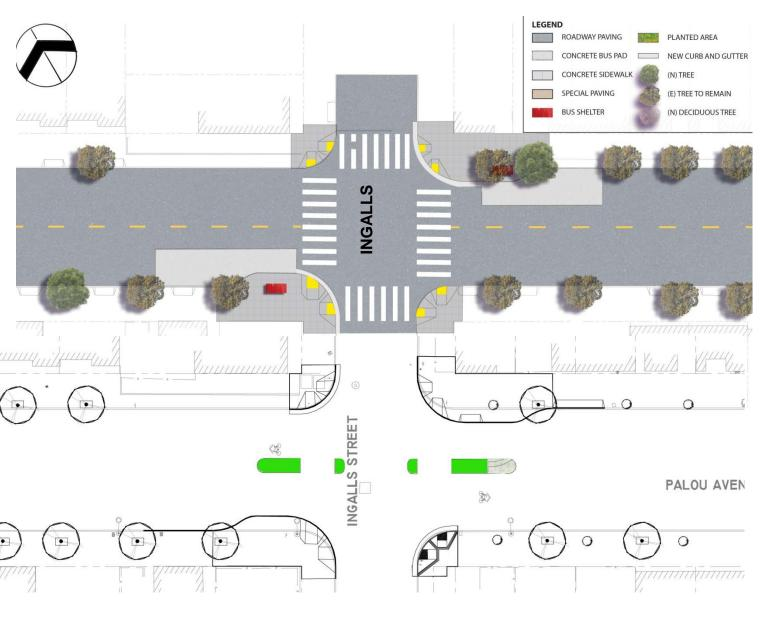


2024

Jennings Street

Recent plan

Proposed: Add bulb-out and planted median island



VISION

SF

2024

SFMTA

SAFETY

ACTION

IN

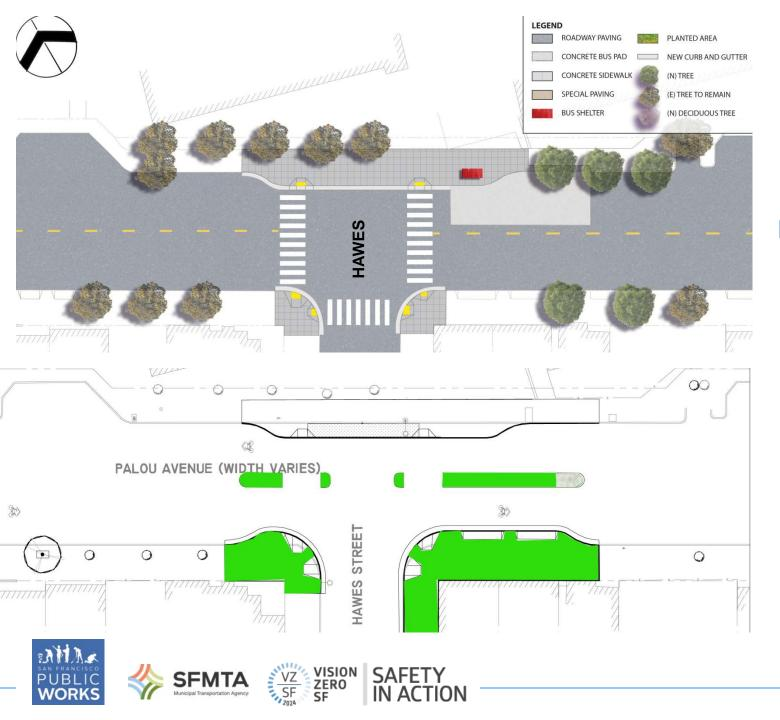
AHAA

PUBL

Ingalls Street

Recent plan

Proposed: Add planted median islands



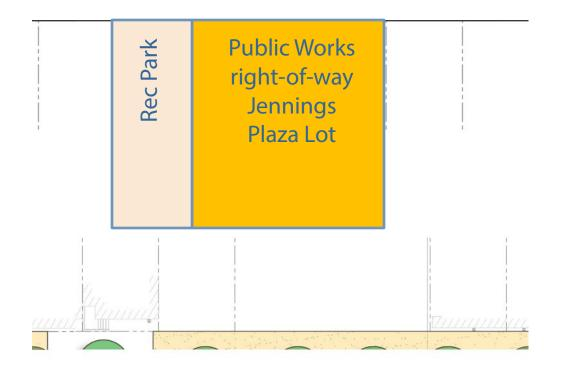
Recent plan

Hawes

Street

Proposed: Add bulb-out and planted median island

Jennings Plaza Lot



Another community group has been working on ideas for Jennings Plaza lot that we learned about on Monday 2/8/16.

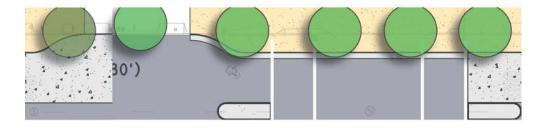
> Lena Miller, Hunters Point Family, will present concept plans for use of the lot.
> This is a great opportunity for community collaboration.

Construction budget:

• Received an OCII grant for \$450,000 construction funding

Next steps:

• sign up to be involved





Concept Plan by Hunters Point Family





Plan View:

Aquaponics
 Presenter: Lena Miller

Concept Plan by Hunters Point Family





Perspective View:

• Aquaponics Presenter: Lena Miller

Title VI of the Civil Rights Act of 1964 states:

- Title VI prohibits discrimination on the basis of race, color, and national origin in programs and activities receiving federal financial assistance.
- San Francisco Public Works wants to ensure that residents and communities impacted by this project have been included in the decision making process.
- Participation in the Title VI questionnaire assists Public Works in assuring that we have an effective and representative community outreach program



Turn in Questionnaire by February 26, 2016

Jennings Plaza Lot: sign up to be involved.

Spring 2016: Tree removal and planting notices will be posted on tree or mailed to adjacent property owners

For project updates, visit: sfpublicworks.org/palou



Questions?

Thank you for participating!

