

Palou Complete Street Project

Barneveld Avenue to Crisp Road

Project overview and concept design Community Meeting #2 May 13, 2015





Agenda

Welcome and introductions

- Project overview, history and goals
- Concept ideas, model block
 - and break-out group discussion
- Questions and answers

5 minutes

10 minutes

45 minutes

15 minutes



Project Team

SAN FRANCISCO PUBLIC WORKS

Oscar Gee, Project Manager

Marci Camacho, Project Management Assistant

Bo Sousa, Streets and Highways

Bill Bulkley, Landscape Architect

Kevin Quach, Landscape Architecture

Julian Pham, Public Affairs

MUNICIPAL TRANSPORTATION AGENCY

Felipe Robles, Transportation Planner







Schedule

Current – June 2015 July 2015 – Fall 2015 Spring 2016 – Spring 2017 planning phase design phase construction

Next meeting presentation of Conceptual Plan: July





Overall Project Budget

Streetscape budget (2011 Prop B funds): \$3.68 million Paving budget: \$3.45 million Sewer budget: \$1.9 million







Improve pedestrian safety

AMA

Provide traffic calming

Greening



Project Goals

Review pedestrian safety, traffic calming, greening, and improved traffic times project goals with guiding policies from:

- Better Streets Plan
- Complete Streets Policy
- Bicycle Plan
- Vision Zero
- Muni Forward
- Walk first
- Green Connections
- Candlestick & Hunters Point Shipyard long term plan

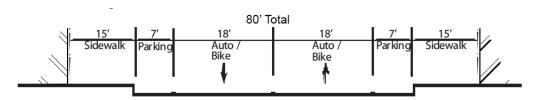
Design Considerations

Pedestrian improvements and amenities at possible intersections of: Quint-Silver, Dunshee, Phelps, Newhall, 3rd, Lane, Keith, Jennings, Ingalls, Hawes, and Crisp-Griffith. Improve visibility at all 4–way stops Enhance bus shelters with "Next Bus" system Streetscape improvements: Street trees and plantings Review Candlestick Park-Hunter's Point Shipyard and Bayview Transportation Improvement Plan from 3rd to Crisp.

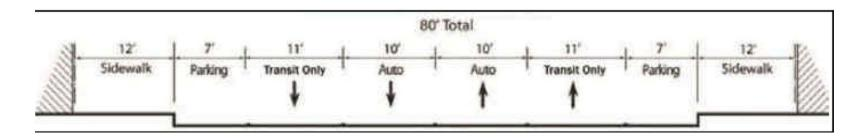


Candlestick Park-Hunter's Point Shipyard Bayview Transportation Improvement Plan Palou Avenue from 3rd to Crisp





Existing Palou street section



Proposed Palou street section



Repaving

Curb ramps

Pedestrian improvements

Landscaping





Key elements of the project





Crosswalks treatments



Pedestrian and bus bulbouts

Design Elements





Street trees



Joint Utility Pole



Bus stop improvements

Planting







Summary of Community Meeting #1 Feedback

Pedestrian safety, traffic and parking:

- 1. Improve visibility at intersections for cars and pedestrians
- 2. Improve the function of the 5 way at Quint/Silver intersection for drivers and pedestrians
- 3. Cars go in the wrong lane to get around the buses, even at Lane and Keith where it is 2 lanes wide.
- 4. Cars are parked to the intersections which make it so hard to see
- 5. There are trees at the street corners that impair visibility
- 6. It is really hard to pull out of driveways.



Summary of Community Meeting #1 Feedback

Block and intersection specific comments:

- 1. Newhall to 3rd (1600 block)- How to make more functional and help with queuing buses and vehicles
- 2. At 3rd Street, the pedestrians don't abide by traffic lights- they just run across the street to catch their buses without paying attention
- 3. 3rd to Lane: Cars parking on sidewalks
- 4. 3rd to Jennings (1300 block):We need to slow down the traffic here.
- 5. High travel speeds occur on the wide lanes.
- 6. Jennings to Ingalls (1200 block): This has a blind crest at the top, which creates many close calls. We need a speed bump to slow traffic down.



Summary of Community Meeting #1 Feedback

Community connection opportunities at:

- 1. Community Garden and Phelps Mini Park
- 2. Vacant lot(s) at Jennings

Greening Opportunities to break up the pavement

1. We need extra effort in greening to offset all this traffic and pollution from buses and cars.

For complete community meeting notes, visit www.sfpublicworks.org/palou

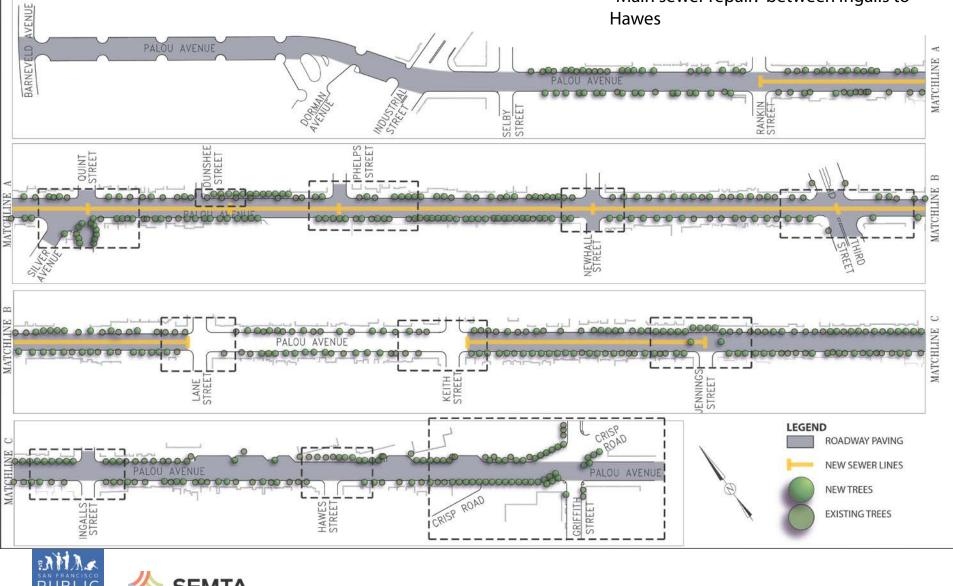


Key plan for intersection concepts

Sewer work not shown on Key Plan:

•Side sewer lateral replacement between Jennings to Ingalls

•Main sewer repair: between Ingalls to Hawes



Quint – Silver

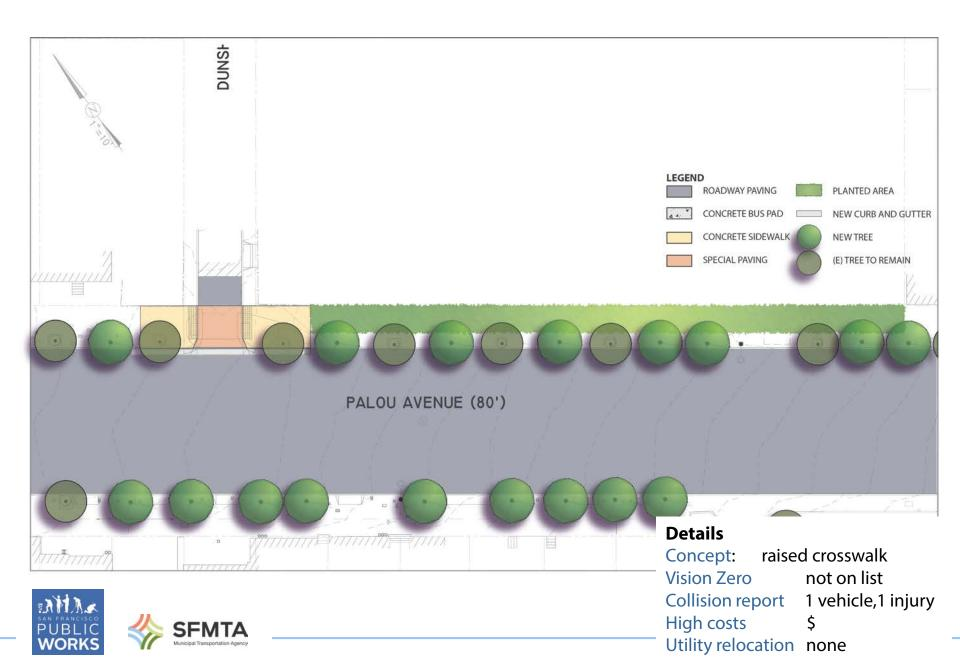
Details

Concept: reduce 5-way intersection

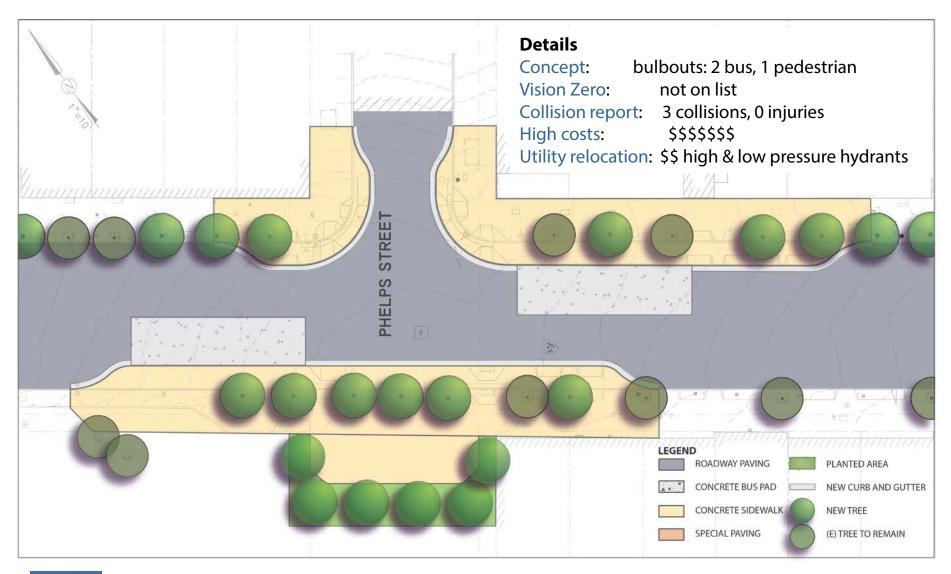




Dunshee Street

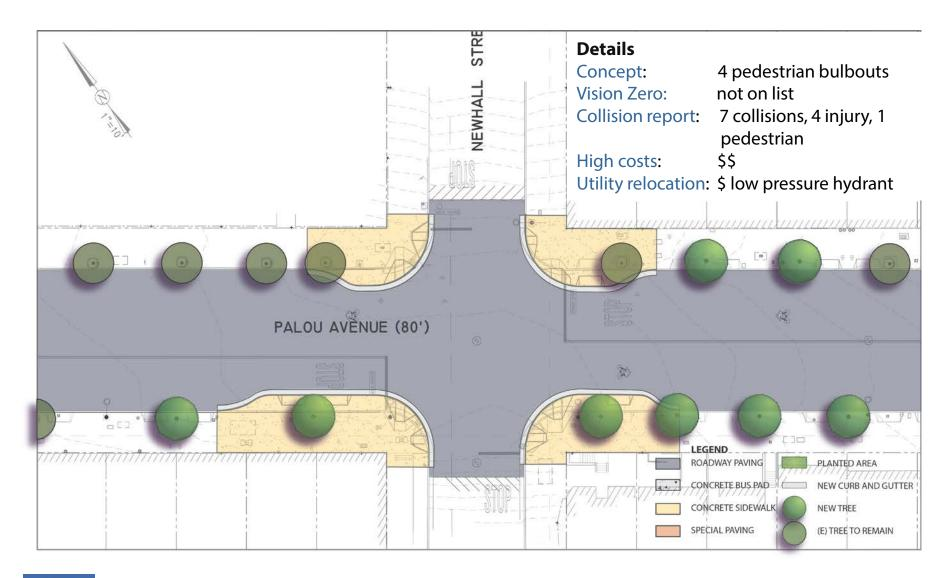


Phelps Street



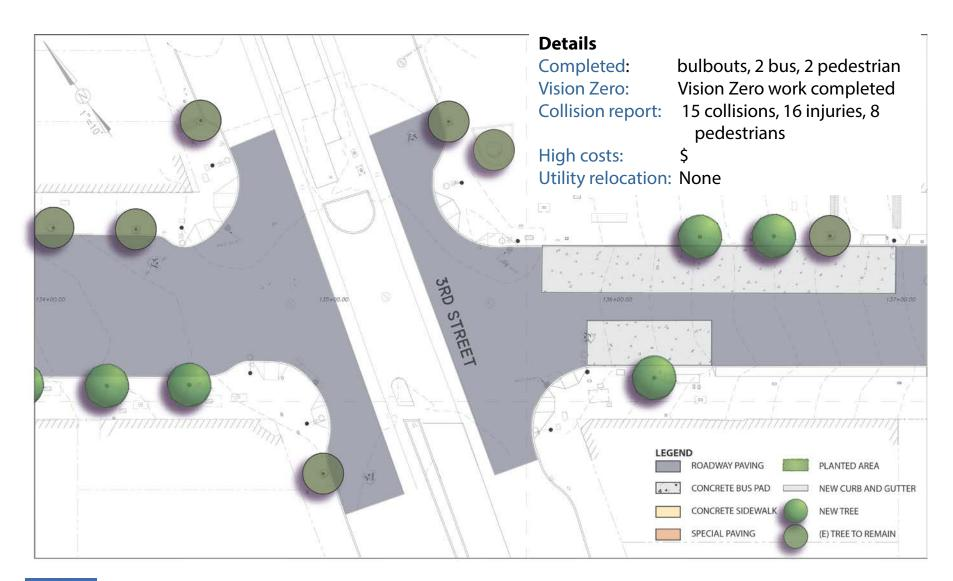


Newhall Street

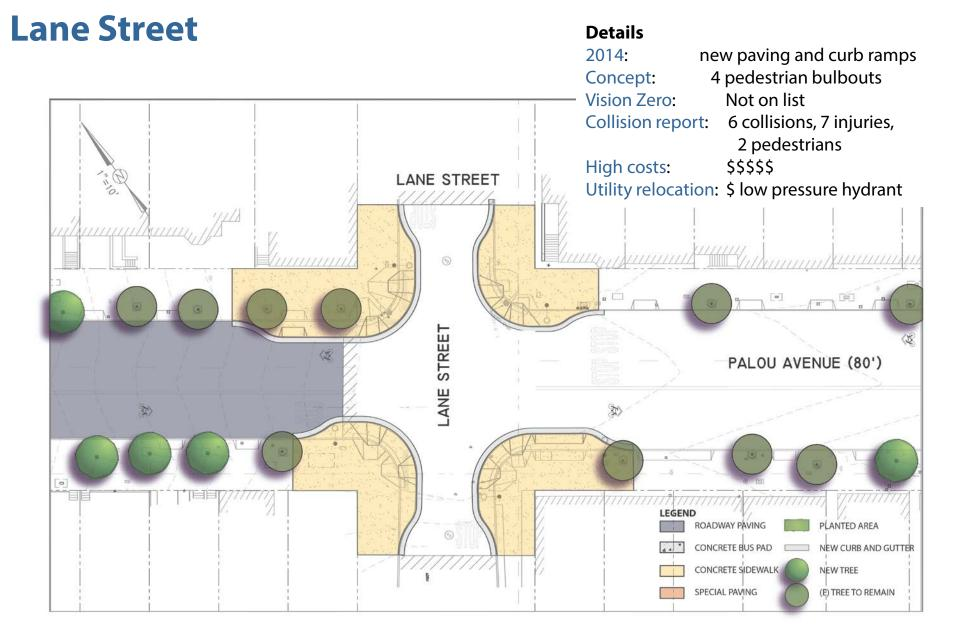




3rd Street



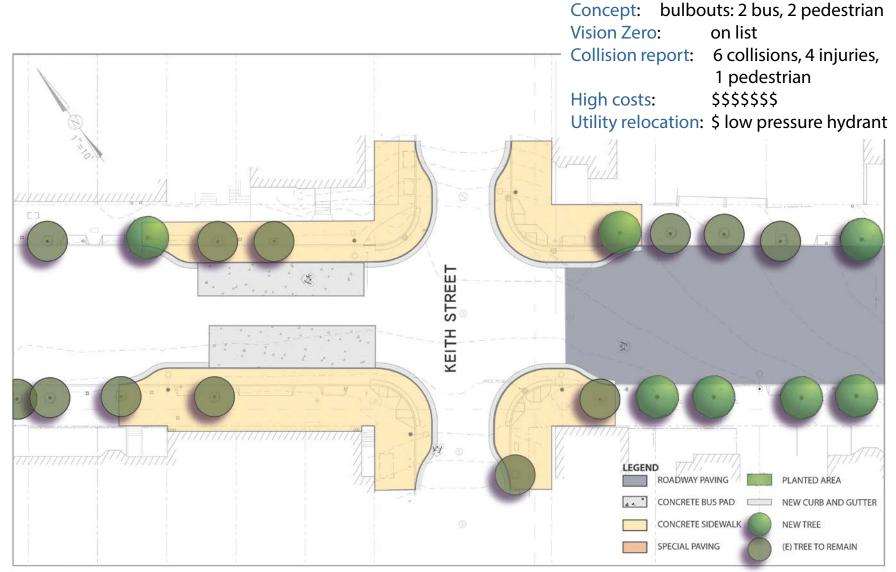






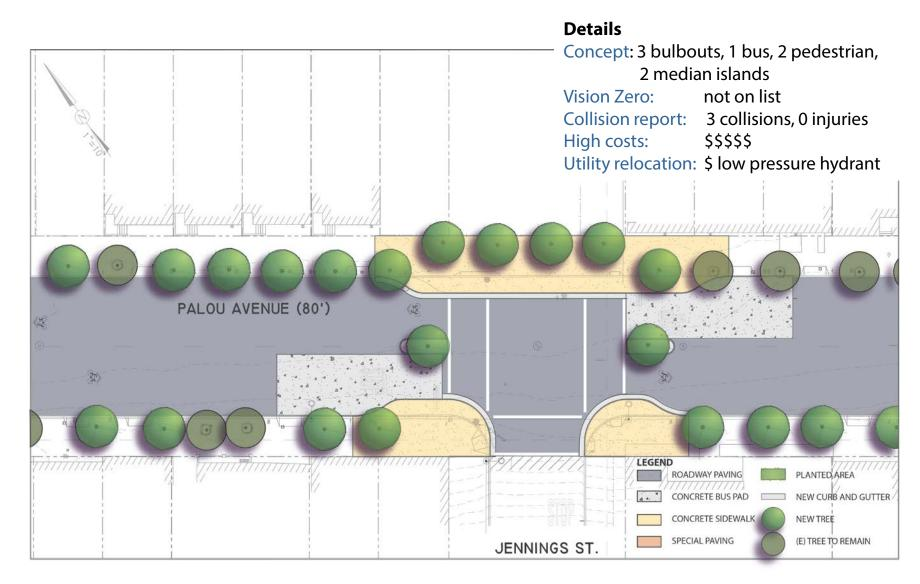
Keith Street

Details

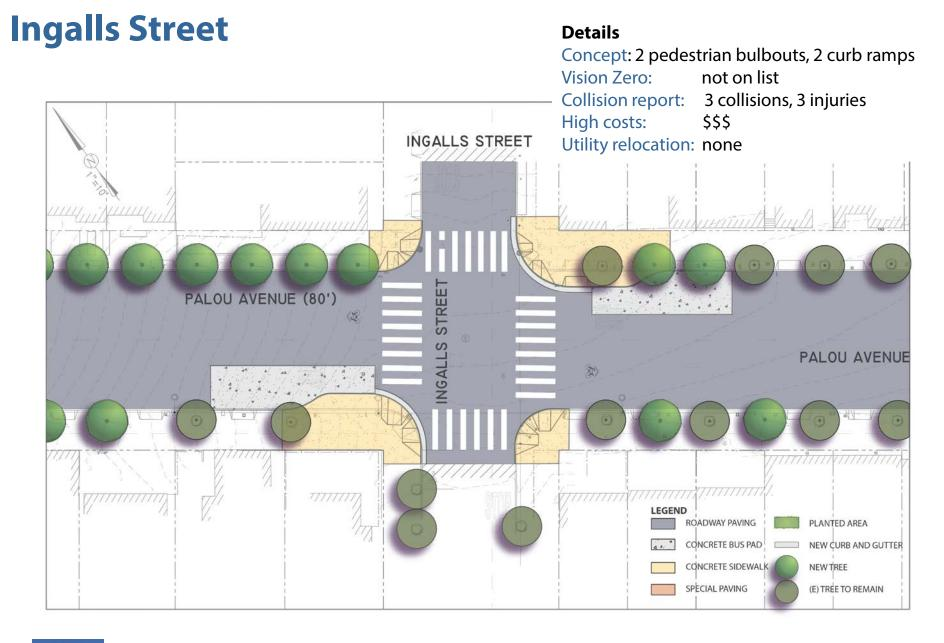




Jennings Street









Hawes Street

Details

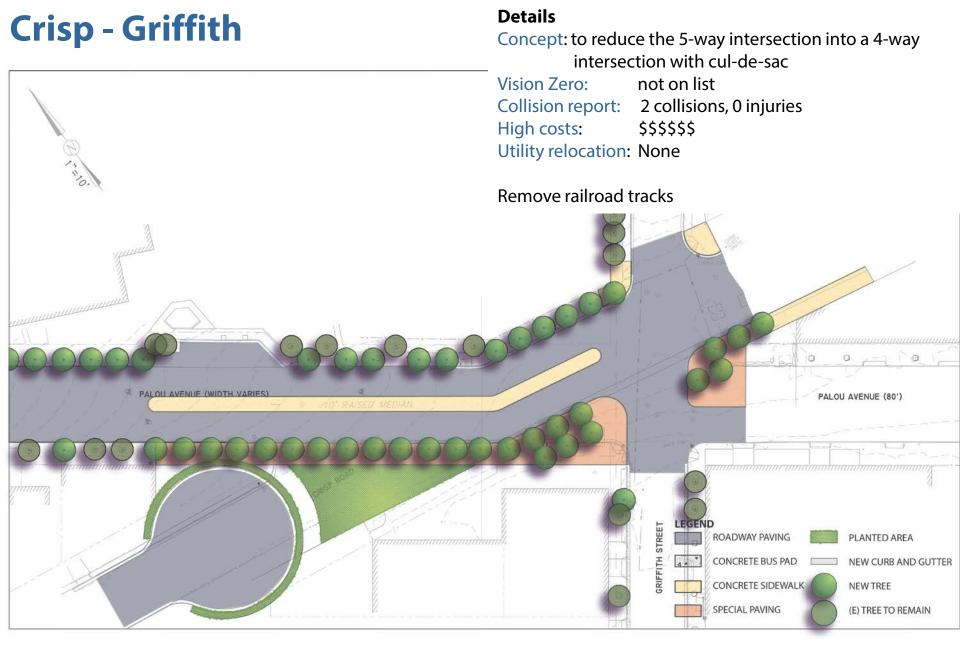
Concept: 3 bulbouts, 1 bus, 2 pedestrian, 2 median islands Vision Zero: not on list Collision report: 3 collisions, 0 injuries \$\$\$\$\$ High costs: Utility relocation: \$ low pressure hydrant MININI MININI

PALOU AVENUE (80')



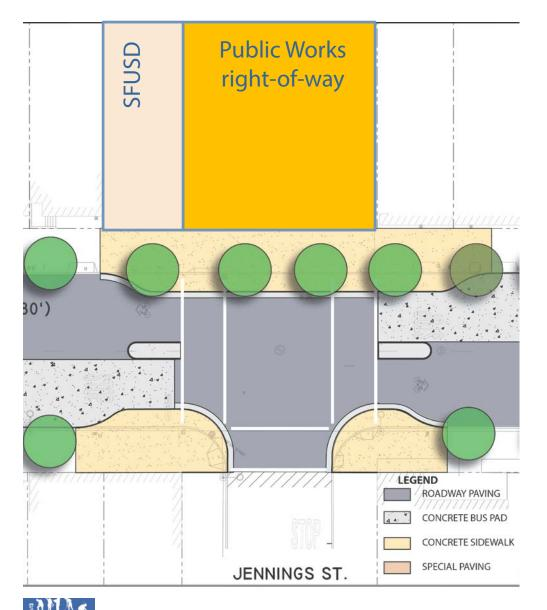


PALOU AVENUE (WIDTH VARIES)





Possible Model Block Opportunity: Jennings





- Public Works right-of-way at Jennings
- San Francisco Unified School District parcel

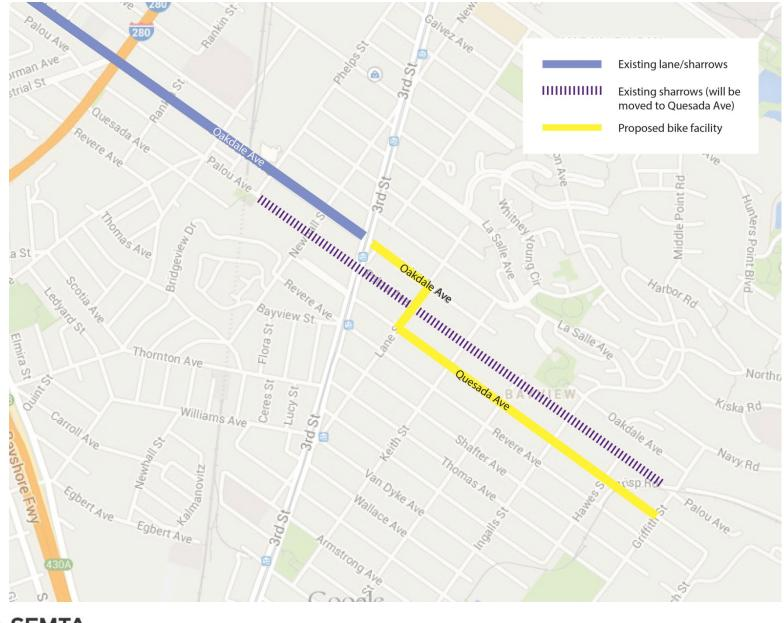
Community would like the opportunity to create a special place along Palou:

All or part of the lot could be used for a mini-park, plaza, sitting area, as well as educational, recreational and artistic functions

Opportunities available:

- OCII grant for \$450,000 construction funding
- Challenge Grant for funding to help with model block project
- SFUSD as a community partner in programming, connecting the school to the greater neighborhood, and potentially for the additional parcel
- Foster community building and stewarding to develop ideas for the lot plan and coordinate with neighbors to make it happen

SFMTA proposed bike route to improve safety







SFMTA proposed bus route



PROPOSED CHANGES

Reroute 23 Monterey 3 blocks south, off Jerrold Ave and onto Palou Ave

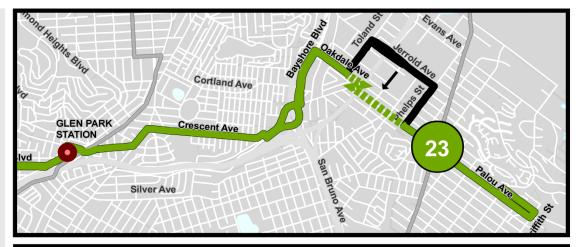
EXPECTED OUTCOMES

Reduce travel time and improve reliability by minimizing twists and turns

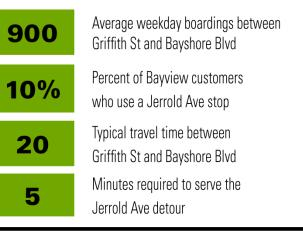
Increase ridership by moving line closer to high-demand residential areas, and away from low-demand industrial areas

Improve the walking, waiting, and riding experience for customers by taking advantage of streetscape improvements along Palou Ave

Faster, more direct trips through Bayview Safer, more comfortable streets for walking and waiting



BY THE NUMBERS



The Jerrold Ave detour **adds over 5 minutes** through Bayview (25% of travel time), but **serves only 10%** of Bayview customers





Title VI of the Civil Rights Act of 1964 states

- Title VI prohibits discrimination on the basis of race, color, and national origin in programs and activities receiving federal financial assistance.
- San Francisco Public Works wants to ensure that residents and communities impacted by this project have been included in the decision making process.
- Participation in the Title VI questionnaire assists SFPW in assuring that we have an effective and representative community outreach program



Discussion and questionnaire

- What are your preferred improvements?
- How would you rank the top 6 intersections? (#1 being top priority)

| Quint-Silver | Lane |
|-----------------|----------------|
| Dunshee | Keith |
| Phelps | Jennings |
| Newhall | _ Ingalls |
| 3 rd | Hawes |
| | Crisp-Griffith |

- Are there any other improvements you would like to see?
- What would you like to see at the Model Block if the grant is approved?





Questions?

Thank you for participating tonight!

