

Palou Complete Street Project

3rd Street to Barneveld Avenue

Project Overview and planning process Community Meeting #1 August 28, 2014







Welcome and introductions Project overview and goals Presentation and questionnaire Questions and answers Next steps

5 minutes 10 minutes 25 minutes 15 minutes 5 minutes









Improve pedestrian safety

Provide traffic calming

Greening

Review pedestrian safety, traffic calming, greening, and improved traffic times project goals with guiding policies from:

- Better Streets Plan
- Complete Streets
 Policy
- Bicycle Plan
- Muni Forward
- Walk first
- Green Connections
- Candlestick & Hunters
 Point Shipyard long
 term plan





OVERALL PROJECT BUDGET:

Streetscape budget (2011 Prop B funds): \$2.4 million Paving budget: \$3.45 million





Design Considerations

Pedestrian improvements and amenities at possible intersections of: Silver & Quint, Dunshee, Phelps, Newhall and 3rd.

Improved pedestrian and vehicle visibility at all 4–way stops

Enhance bus shelters with "Next Bus" system

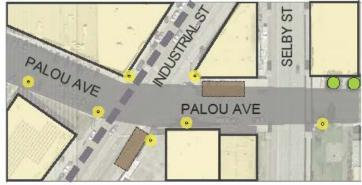
Streetscape improvements: Street trees and plantings





Paving: Barneveld Ave. to Industrial St.





PROJECT GOALS: RE-PAVE STREETS





Paving: Industrial St. to Silver Ave.





LEGEND

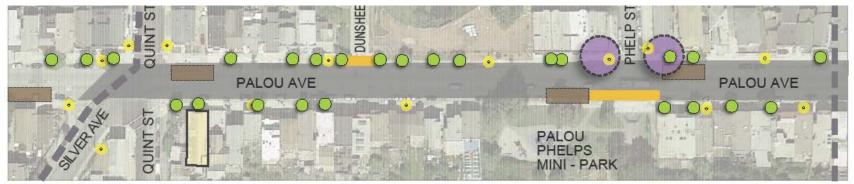


PROJECT GOALS: RE-PAVE STREETS





Paving and Streetscape: Silver Ave. to 3rd St.






STREET TREE - (E)

SFMTA

EXISTING

(E)



improvements









Crosswalks treatments



Pedestrian and bus bulbouts

Design elements





Bus stop improvements



23

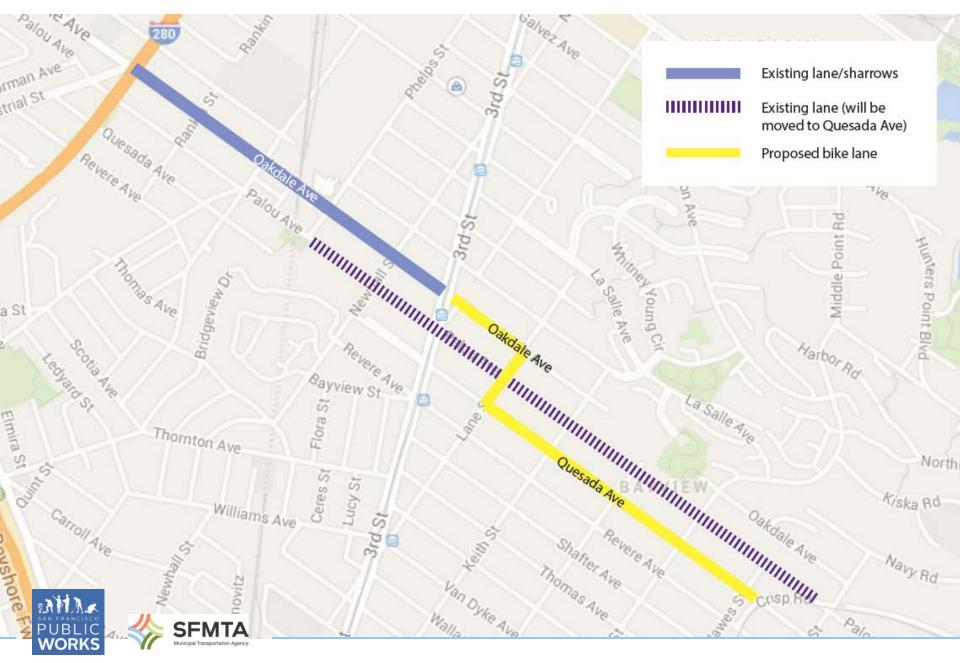




Planting

Street trees

SFMTA proposed bike route to improve safety



SFMTA proposed bus route



PROPOSED CHANGES

Reroute 23 Monterey 3 blocks south, off Jerrold Ave and onto Palou Ave

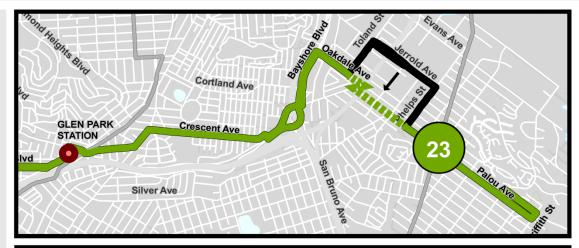
EXPECTED OUTCOMES

Reduce travel time and improve reliability by minimizing twists and turns

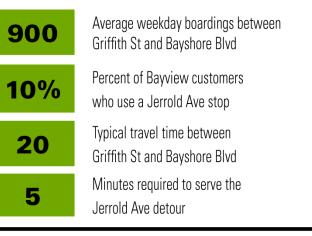
Increase ridership by moving line closer to high-demand residential areas, and away from low-demand industrial areas

Improve the walking, waiting, and riding experience for customers by taking advantage of streetscape improvements along Palou Ave

Faster, more direct trips through Bayview Safer, more comfortable streets for walking and waiting



BY THE NUMBERS



The Jerrold Ave detour **adds over 5 minutes** through Bayview (25% of travel time), but **serves only 10%** of Bayview customers





Adjacent projects

- Quesada: Proposed bike route's goal is to improve bicycle safety
- Oakdale Paving improvements

See FAQ sheet for additional information



Schedule

Streetscape and paving

Current – Oct 2014 Nov 2014 – Jul 2015 Aug 2015 – Dec 2015 Jan 2016 – Jan 2017 planning phase design bid / award construction







San Francisco Public Works

Frank Filice, Project Manager

Marci Camacho, Project Management Assistant

Julian Pham, Public Affairs

Municipal Transportation Agency

Chris Pangilinan, Transportation Engineer

Felipe Robles, Transportation Planner



Compliance with Title VI of the Civil Rights Act of 1964

- Title VI prohibits discrimination on the basis of race, color, and national origin in programs and activities receiving federal financial assistance.
- San Francisco Public Works wants to ensure that residents and communities impacted by this project have been included in the decision making process.
- Participation in the Title VI questionnaire assists DPW in assuring that we have an effective and representative community outreach program



Discussion and questionnaire What works and what doesn't?



Questions and next steps

