
Potrero Corridor Complete Streets Project

Community Meeting #2

July 30, 2013



Meeting Agenda



Welcome

Presentation

Open House & Project Survey

10 Minutes20 Minutes60 Minutes

Project Team







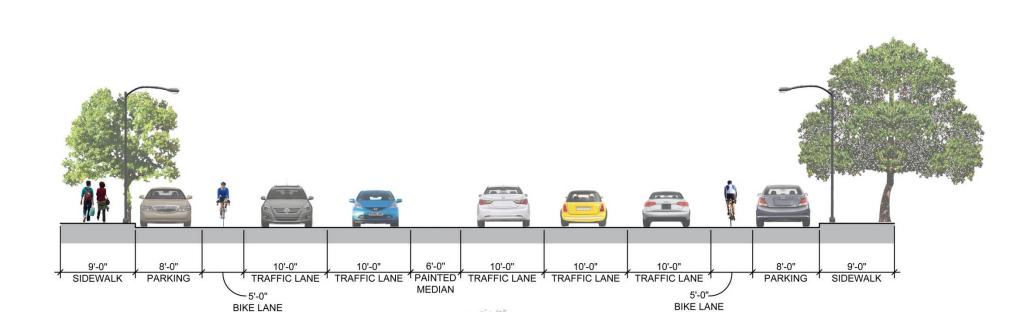


Services of the San Francisco Public Utilities Commission

SAN FRANCISCO PLANNING DEPARTMENT

Existing Conditions





Total Street Width: 100 feet

Guiding Policies



- Transit First Policy
- Pedestrian Strategy
- Better Streets Plan
- Transit Effectiveness Project (TEP)

Mission District Streetscape Plan





DRAFT DOCUMENT OCTOBER 2010

Pedestrian and streetscape improvements on Potrero Avenue and Hampshire Street were included in the Mission District Streetscape Plan (MDSP), adopted by the Board of Supervisors in 2010



PLANNIN

Water & Sewer Upgrades





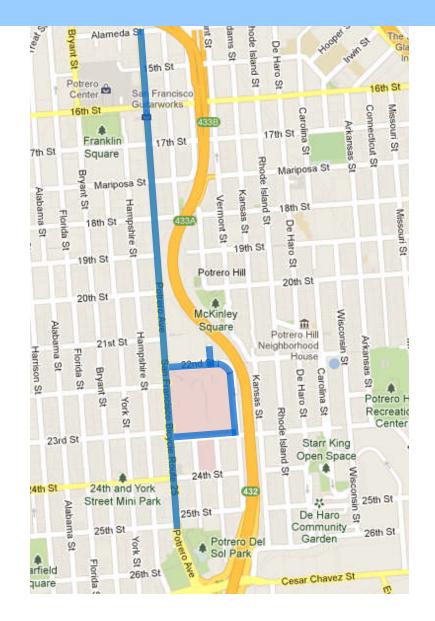
Install new water mains 8", 12", 16" diameter:

- Potrero Avenue 21st to 25th
- 22nd Street
 Potrero to San Bruno
- 23rd Street
 Potrero to Vermont

For additional inquiries, please contact SFPUC-Water PR Officer Roberto Lopez at (415) 554-3286

Repaving

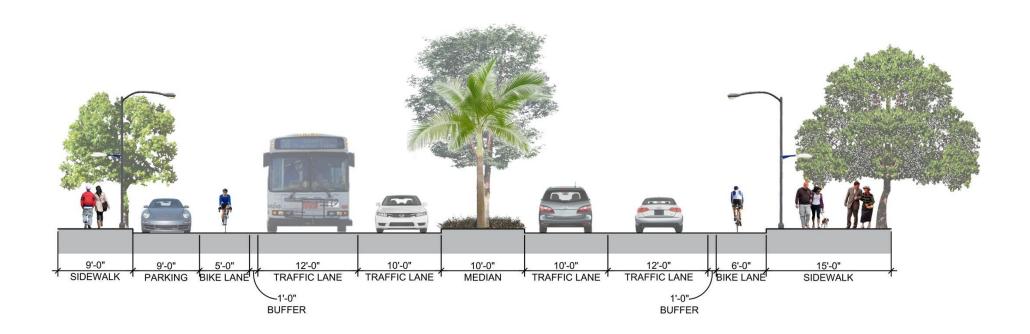




- Potrero Avenue Alameda to 25th
- 22nd Street Potrero to Vermont
- 23rd Street Potrero to Vermont
- Vermont Street 22nd to 23rd
- San Bruno Avenue 22nd to End

Previous Design: New Median & Wider Sidewalks





Existing Pedestrian Environment





- Narrow 9-foot sidewalks
- Existing street does not include pedestrian refuges
- Closed crosswalk at 23rd
 Street East
- 13 pedestrian collisions in 5 years

Traffic Volumes





- Serves local and regional traffic
- Daily weekday traffic of 24,000 to 28,000
- Peak hour volume of 1,000 to 1,500 in each direction
- Total of 95 traffic collisions over past 5 years

Muni Information





9/9L San Bruno and 33 Stanyan

- Combined 4 minute frequency during most of the day
- Average of 12,000 passengers riding on corridor
- Approximately 7,000 board/disembark within corridor
- Traffic congestion and stop spacing delay buses

Bicycles

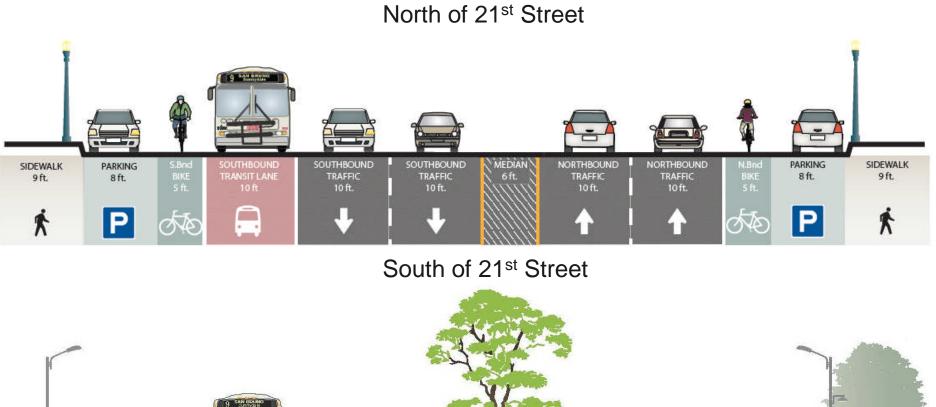




- Potrero bike lanes provide connection between downtown and southeast
- Average weekday traffic of 250 cyclists
- Peak hour volumes of 20 to 40 in each direction
- 8 collisions involving bicyclists in the past 5 years.

Proposed Configuration





SIDEWALK


9ft

8.5ft

Sinder

Design Features: Muni Improvements





- Removes buses from traffic congestion southbound from 17th to 25th Street
- Faster services with 2-3 block bus stop spacing
- Proposal would save 20+ percent of travel time within corridor
- Selective replacement of aged overhead poles and wires will ensure safe trolley bus operations

Design Features: Sidewalk Improvements





- Wider sidewalk along General Hospital
- Sidewalk bulb outs
- Pedestrian refuge islands
 - New crosswalk at 23rd Street

Design Features: Streetscape





Street lighting

Median planting

Design Features: Streetscape





COBBLESTONE MEDIAN PAVING

ADAM'S NEEDLE Yucca filamentosa



DWARF VARIEGATED FLAX Phormium duet FOX TAIL AGAVE Agave attenuata BLUE PICKLE Senecio mandraliscae

Median planting

Design Features: Summary



- Widened sidewalks
- Landscaped median and pedestrian refuge islands
- Improved transit travel times and reliability
- Retains same number of auto and bicycle lanes
- Improvements made possible by removing less than 10 percent of parking in project area



- June 2013 Feb 2014 Design
- September 2013 **Community Meeting #3**
- February 2014
- **Advertise Contract**
- April 2014 August 2015 Construction





- 2011 Road Repaving and Safety Bond provides \$3.2M for improvements between 21st and 25th Streets
- Transit Effectiveness Project funds pending November 2014 for 11th Street, Potrero Avenue, Bayshore Boulevard

Cristina C. Olea **sfdpw.org/potrero** cristina.c.olea@sfdpw.org 415-558-4004

Chris Pangilinan **sfdpw.org/potrero** chris.pangilinan@sfmta.com 415-701-4578

sfdpw.org/potrero